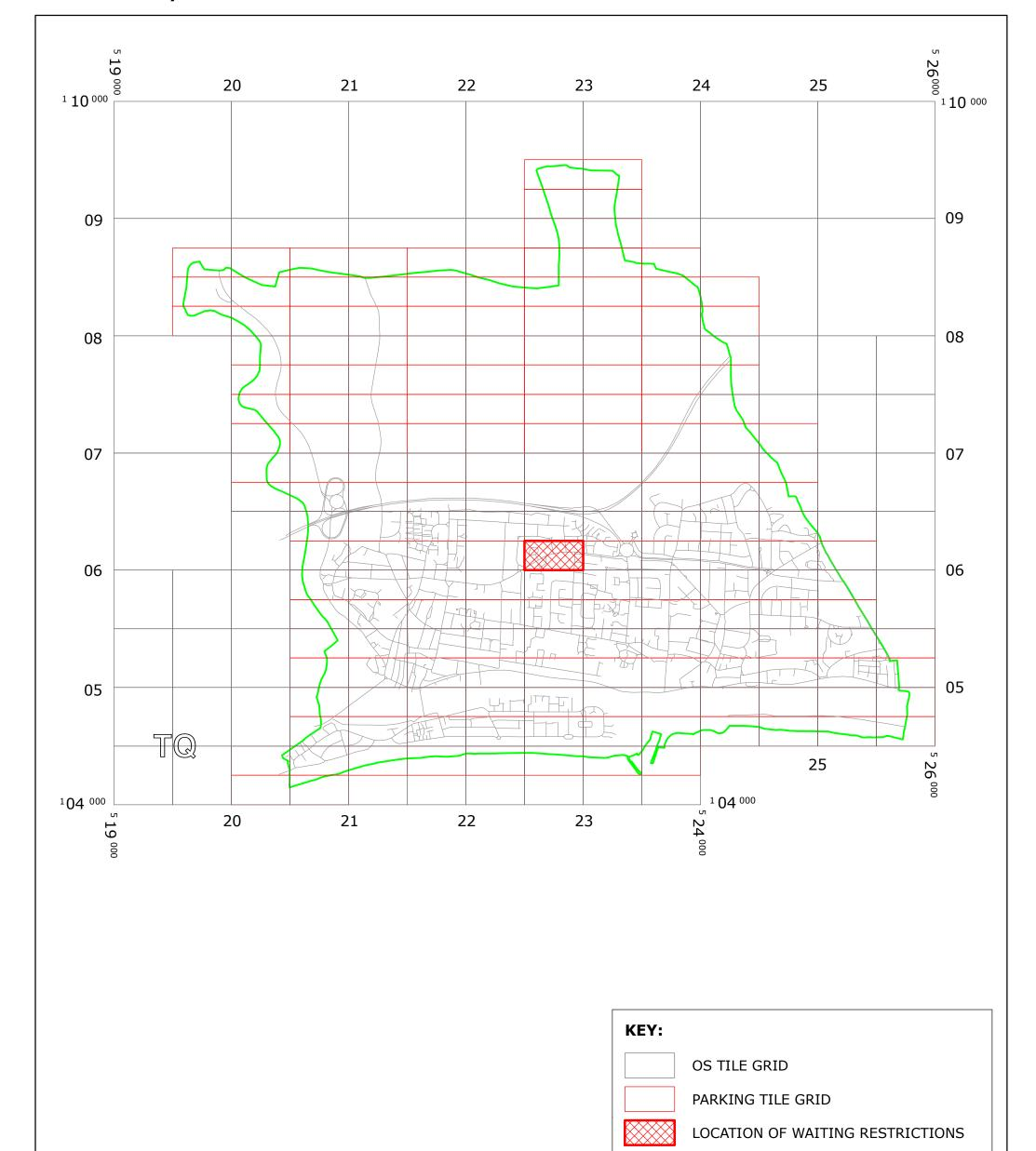
# WEST SUSSEX COUNTY COUNCIL ((ADUR DISTRICT) (PARKING PLACES AND TRAFFIC REGULATION) (CONSOLIDATION) ORDER 2009) (SHOREHAM-BY-SEA: UPPER SHOREHAM ROAD AMENDMENT) ORDER 2016



#### SHOREHAM/SOUTHWICK: LOCATION OF WAITING RESTRICTIONS





West Sussex County Council Residents & Environmental Services The Grange, Tower Street Chichester West Sussex PO19 1RH WEST SUSSEX COUNTY COUNCIL ((ADUR DISTRICT) (PARKING PLACES AND TRAFFIC REGULATION) (CONSOLIDATION) ORDER 2009)

(SHOREHAM-BY-SEA: UPPER SHOREHAM ROAD AMENDMENT) ORDER 2016

PARISH BOUNDARY

**ROAD NETWORK** 

LOCATION OF WAITING RESTRICTIONS

Reproduced from or based upon 2013 Ordnance Survey material with permission of the Controller of HMSO

(c) Crown Copyright reserved. Unauthorised reproduction infringes Crown copyright and may lead to prosecution or civil proceedings West Sussex County Council Licence No. 100023447

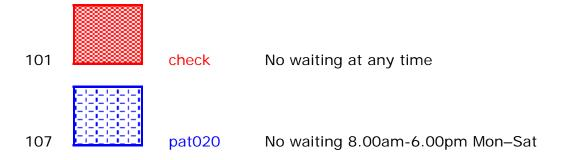
N

SCALE: 1:30,000 DATE: 26/09/2016

#### **Key for Waiting Restrictions**

All areas over which the provision of the orders apply are defined by the shaded areas as shown on the following plans plus a contiguous area not indicated on the plans of verge and/or footway between the carriageway edge and the highway boundary. The plans in this schedule are based upon grid references of the Ordnance Survey National Grid defined by the OSGB 36 triangulation.

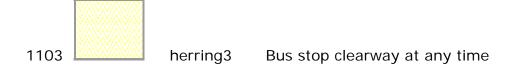
#### Prohibition of waiting at any time



#### Free Limited Waiting



#### Clearways



## WEST SUSSEX COUNTY COUNCIL ((ADUR DISTRICT) (PARKING PLACES & TRAFFIC REGULATION) (CONSOLIDATION) ORDER 2009)

## (SHOREHAM-BY-SEA: UPPER SHOREHAM ROAD AMENDMENT) ORDER 2016

West Sussex County Council in exercise of their powers under Sections 1 (1) 2 (1) and (2), 4 (2), 45, 46, 49 and 53 and Part IV of Schedule 9 of the Road Traffic Regulation Act 1984 ("the Act") as amended and of all other enabling powers and after consultation with the Chief Officer of Police in accordance with Part III of Schedule 9 to the Act hereby make the following Order:-

- This Order shall come into operation on the Twenty Sixth day of September 2016 and may be cited as "West Sussex County Council ((Adur District) (Parking Places & Traffic Regulation) (Consolidation) Order 2009) (Shoreham-by-Sea: Upper Shoreham Road Amendment) Order 2016".
- 2. The "West Sussex County Council (Adur District) (Parking Places & Traffic Regulation) (Consolidation) Order 2009" is hereby amended by the replacement of the plan specified in the First Schedule to this Order, with the plan specified in the Second Schedule, attached hereto.

## FIRST SCHEDULE Plans to be Replaced

TQ2206SES (Issue Number 3)

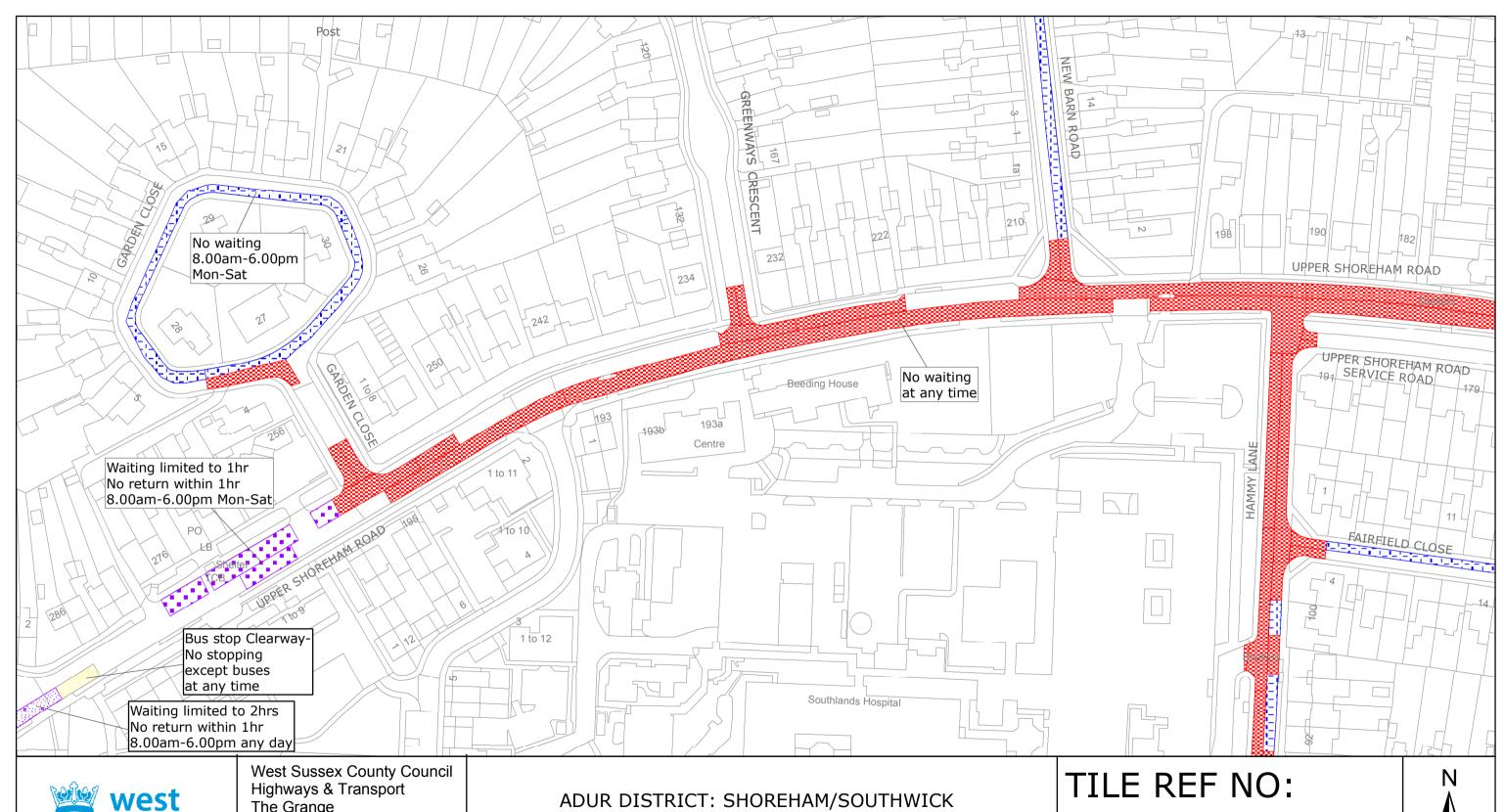
## SECOND SCHEDULE Replacement Plans

TQ2206SES (Issue Number 4)

THE Common Seal of THE WEST SUSSEX COUNTY COUNCIL was hereto affixed the	)
day of SEPTEMBER 2016	)
D. Rovland	)
Authorised Signatory ADR9006-MM	)

((0)0)31)? (00) ((0)0)31)? (00) (1)313 (1)31

04/08 PELECATED AUTHORITY





West Sussex County Council Highways & Transport The Grange Tower Street Chichester West Sussex PO19 1RH

ADUR DISTRICT: SHOREHAM/SOUTHWICK

WAITING RESTRICTIONS

SHEET ISSUE NO 4
SHEET ACTIVE FROM - 26/09/2016

TQ2206SES

SCALE: 1:1250 at A3 size

Reproduced from or based upon 2013 Ordnance Survey material with permission of the Controller of HMSO (c) Crown Copyright reserved.

Unauthorised reproduction infringes Crown copyright and may lead to prosecution or civil proceedings West Sussex County Council Licence No. 100023447